TSX-V: RVG OTCQB: RVLGF

revival-gold.com



PURSUING A REVIVAL IN GOLD

Precious Metals Summit, Beaver Creek September 20-22, 2018

DISCLAIMER



This document has been prepared by Revival Gold Inc. ("Revival Gold" or, the "Company") solely for the use in the presentation being given in connection with the recipient's evaluation of the Company which is defined and outlined further herein. It is a presentation of information about the Company's activities as the date of the presentation. It is information in a summary form and does not purport to be complete. It is not intended to be relied upon as advice to investors or potential investors and does not take into account the investment objectives, financial situation or needs of any particular investor. These should be considered, with or without professional advice, when deciding if an investment is appropriate.

The information contained in this presentation is derived from estimates made by the Company, information that has been provided to the Company by other parties, and otherwise publicly available information concerning the Company and does not purport to be all-inclusive or to contain all the information that an investor may desire to have in evaluating whether or not to make an investment in the Company. The information has not been independently verified and is subject to material updating, revision and further amendment.

No representation or warranty, express or implied, is made or given by or on behalf of the Company or any of its affiliates or subsidiary undertakings or any of the directors, officers or employees of any such entities as to the accuracy, completeness or fairness of the information or opinions contained in this presentation and no responsibility or liability is accepted by any person for such information or opinions. In furnishing this presentation, the Company does not undertake or agree to any obligation to provide the attendees with access to any additional information or to update this presentation or to correct any inaccuracies in, or omissions from, this presentation that may become apparent. No person has been authorized to give any information or make any representations other than those contained in this presentation and, if given and/or made, such information or representations must not be relied upon as having been so authorized. The information and opinions contained in this presentation are provided as at the date of this presentation. The contents of this presentation are not to be construed as legal, financial or tax advice. Each prospective investor should contact his, her or its own legal adviser, independent financial adviser or tax adviser for legal, financial or tax advice.

This presentation includes certain "forward-looking statements" which are not comprised of historical facts. Forward-looking statements include estimates and statements that describe the Company's future plans, objectives or goals, including words to the effect that the Company or management expects a stated condition or result to occur. Forward-looking statements may be identified by such terms as "believes", "anticipates", "expects", "estimates", "may", "could", "would", "will", or "plan". Since forward-looking statements are based on assumptions and address future events and conditions, by their very nature they involve inherent risks and uncertainties. Although these statements are based on information currently available to the Company, the Company provides no assurance that actual results will meet management's expectations. Risks, uncertainties and other factors involved with forward-looking information could cause actual events, results, performance, prospects and opportunities to differ materially from those expressed

or implied by such forward-looking information. Forward looking information in this presentation includes, but is not limited to, the Company's objectives, goals or future plans, statements, exploration results, potential mineralization, the estimation of mineral resources, exploration and mine development plans, timing of the commencement of operations and estimates of market conditions. Factors that could cause actual results to differ materially from such forward-looking information include, but are not limited to failure to identify mineral resources, failure to convert estimated mineral resources to reserves, the inability to complete a feasibility study which recommends a production decision, the preliminary nature of metallurgical test results, delays in obtaining or failures to obtain required governmental, environmental or other project approvals, political risks, uncertainties relating to the availability and costs of financing needed in the future, changes in equity markets, inflation, changes in exchange rates, fluctuations in commodity prices, delays in the development of projects, capital, operating and reclamation costs varying significantly from estimates and the other risks involved in the mineral exploration and development industry, and those risks set out in the Company's public documents filed on SEDAR. Although the Company believes that the assumptions and factors used in preparing the forward-looking information in this presentation are reasonable, undue reliance should not be placed on such information, which only applies as of the date of this presentation, and no assurance can be given that such events will occur in the disclosed time frames or at all. The Company disclaims any intention or obligation to update or revise any forward-looking information, whether as a result of new information, future events or otherwise, other than as required by law. This presentation does not constitute or form part of any offer or invitation for the sale or purchase of securities or any of the assets, business or undertaking described herein nor shall it or any part of it form the basis of or be relied on in connection with, or act as any inducement to enter into, any contract or commitment whatsoever. Recipients of this presentation who are considering an investment in the Company are reminded that any such purchase or subscription must not be made on the basis of the information contained in this presentation but are referred to the entire body of publicly disclosed information regarding the Company.

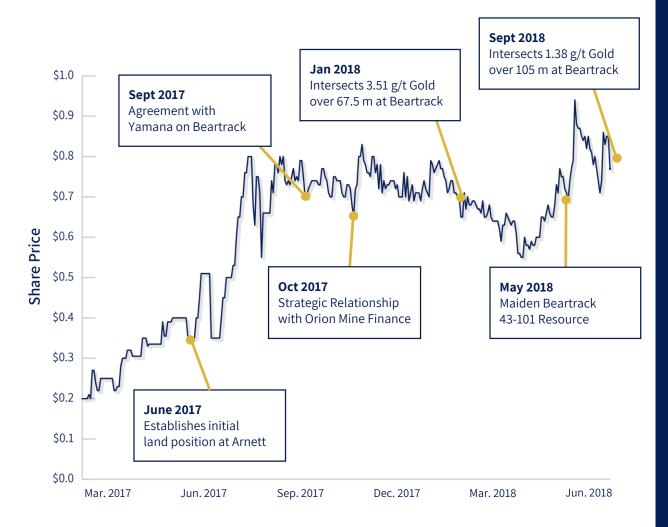
This presentation is being supplied to you solely for your information and may not be reproduced, further distributed or published in whole or in part by any other person. Distribution of this presentation may be restricted or prohibited by law. Recipients are required to inform themselves of, and comply with, all such restrictions or prohibitions and the Company does not accept liability to any person in relation thereto. Neither this presentation nor any copy of it may be taken or transmitted into the United States of America or distributed directly or indirectly, in the United States of America or to any resident thereof except in compliance with U.S. securities laws.

The technical and scientific information in this document was reviewed and approved by Steven T. Priesmeyer, C.P.G., VP, Exploration and a Qualified Person under National Instrument 43-101.

REVIVAL GOLD INC. OVERVIEW



A growth company in gold



Source: Revival Gold; *See Endnote 1 and page 17 for further details.

SNAP SHOT

- Reigniting the former producing Beartrack-Arnett gold project in the U.S.
- 1.2 mm oz indicated and 0.8 mm oz inferred gold resource*
- **8,000 meter** drill program underway
- \$32 mm market cap with \$4.7 mm cash*
- Veteran team backed by Orion Mine Finance

KEY LEADERSHIP





Hugh Agro | President & CEO B.Sc. (Mining Engineering), MBA, P.Eng. Mining engineer and executive. Former EVP, Kinross Gold.



Diane R. Garrett | Non-Exec Chairman M.Sc. (Minerals Economics), Ph.D. (Engineering)

CEO of Nickel Creek Platinum Corp., former CEO of Romarco Minerals.



Wayne Hubert | Director
B.Sc. (Chemical Engineering), MBA
CEO of InZinc Mining, former CEO of Andean
Resources.



Don Birak | Director B.Sc., M.Sc. (Geology) Former SVP, Coeur Mining and VPX AngloGold NA. Fellow of AusIMM, SME Regis. Mem., QP for NI 43-101 TRs



B.Comm., CPA, CA

Accounting and finance professional. Work experience with both majors and juniors.

Adam Rochacewich | VP and CFO



Steve Priesmeyer | VP Exploration B.Sc., M.Sc. (Geology). C.P.G. Geologist with experience in projects from grassroots through feasibility. QP for NI 43-101 TRs



Pete Blakeley | General Manager
B.Sc. (Geological Engineering)
Geological engineer, former Site Manager,
Meridian Beartrack and Chief Engineer, Andean
Resources.



Andrea Totino | IR Manager B.Comm., Public Relations Cert. Investor relations professional, key organizing member of the Idaho Mining Coalition.

POSITIONED IN NORTH AMERICA

Wise River

Beaverhead-Deerlodge

National Forest Polaris

Nicholia

Blue Dome

Twin Bridges

Otis Gold

Kilgore

Ball Place

Wisdom

BEARTRACK-ARNETT

e-Cobalt

Challis

Bayhorse

Idaho Project

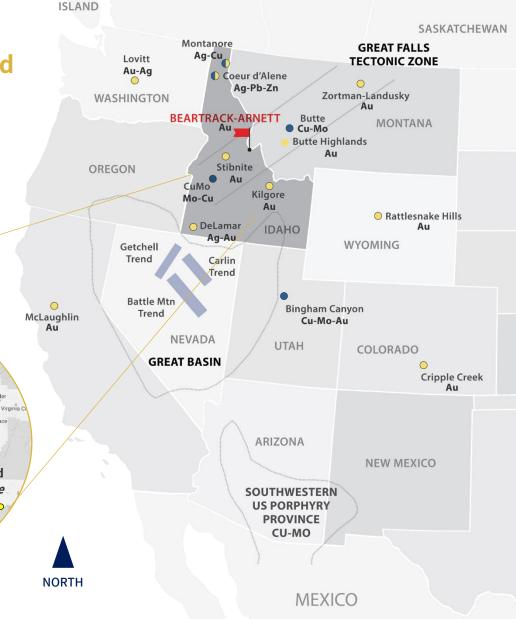
Goldburg

50 miles 80 km BRITISH COLUMBIA



ALBERTA

North America is the 2nd largest gold-producing region in the world



Edwardsburg

Midas Gold

National Forest

Stibnite

BEARTRACK GOLD PROJECT

Former producer. Open pit, heap leach mining of oxides in the 1990's recovered 600,000 oz gold

- 2018 maiden resource*:
 - 1.2 million oz @ 1.13 g/t Au indicated
 - 0.8 million oz @ 1.41 g/t Au inferred
- 5 km strike length to known gold system; open to the SW and at depth
- 8,000 m resource expansion core drill program underway





*See Endnote 1.

ARNETT GOLD PROJECT

2,380 hectare land position adjoining Beartrack

- Pincock Allen & Holt studies

 in mid-90's reported

 approximately 400,000 oz gold in

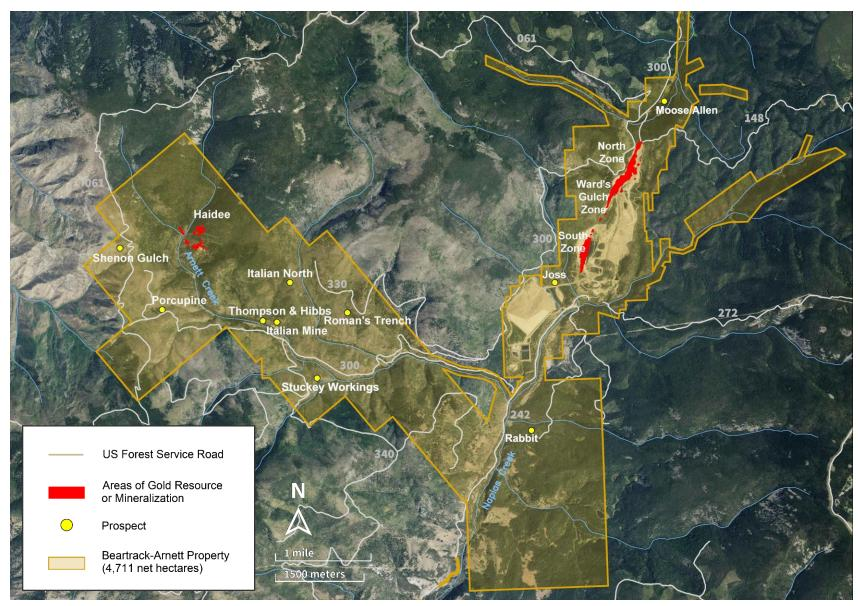
 historic resource and open pit
 heap leach potential*
- One third of 2017 surface rock samples graded > 1 g/t Au
- Permit application in process for 52 drill pad locations



*See Endnote 2.

LAND POSITION - 4,700 HECTARES

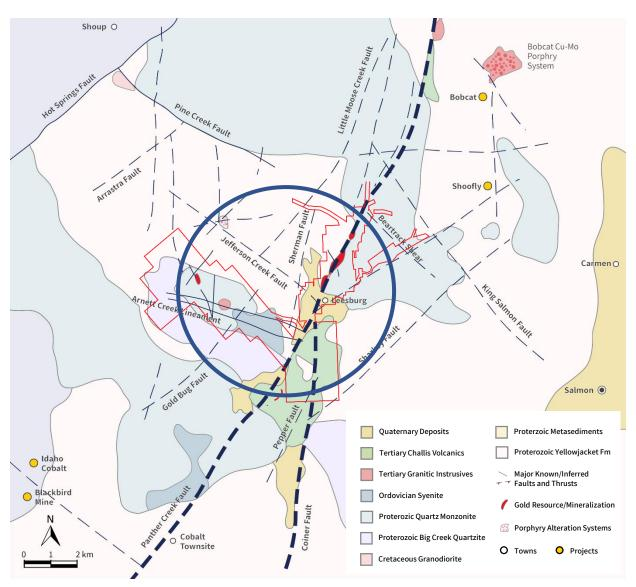




SIGNIFICANT GOLD ENDOWMENT



Combined production and resources to-date of >3.5 MM oz Au*



*See Endnote 3.

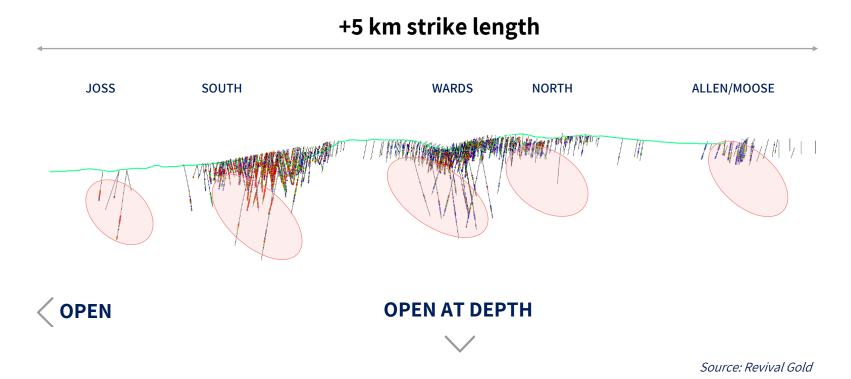
Source: Revival Gold

BEARTRACK PROPERTY-WIDE POTENTIAL



5 km length to known gold system

- Known mineralization in five locations; intersected to-date from about 1,520 to 2,270 meters elevation
- Orogenic gold deposit open to south-west along strike and open at depth



2018 EXPLORATION PLANS



BEARTRACK

C\$4.5MM

In progress

- Resource estimate (complete)
- Prepare and submit permit for Allen/Moose and Rabbit targets (complete)
- 8,000 m core drilling program targeting resource expansion (underway)
- Metallurgical work (underway)

ARNETT

~C\$1.0MM

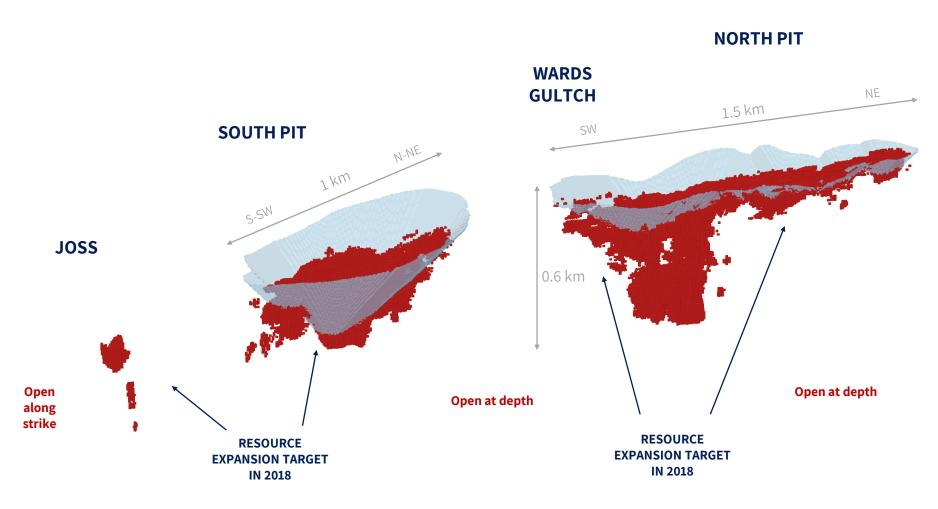
Subject to permitting

- Permit 52 drill pad locations
- Targeting up to an initial 2,000 m of core drilling
- Integrate new drilling with historic results and assess at current gold price

BEARTRACK EXPANSION OPPORTUNITIES



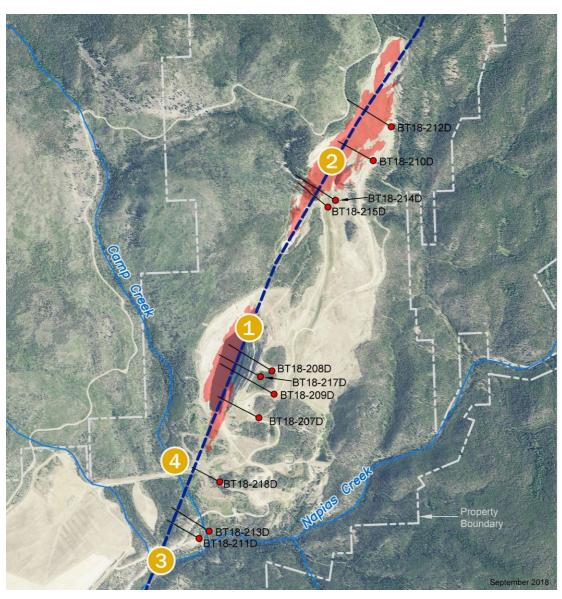
3D block model looking north-west



Source: Revival Gold

BEARTRACK 2018 DRILL PROGRAM STATUS





TARGET AREAS

- South Pit Zone
- 2 North Pit Zone
- 3 Joss Zone
- 4 Between South & Joss



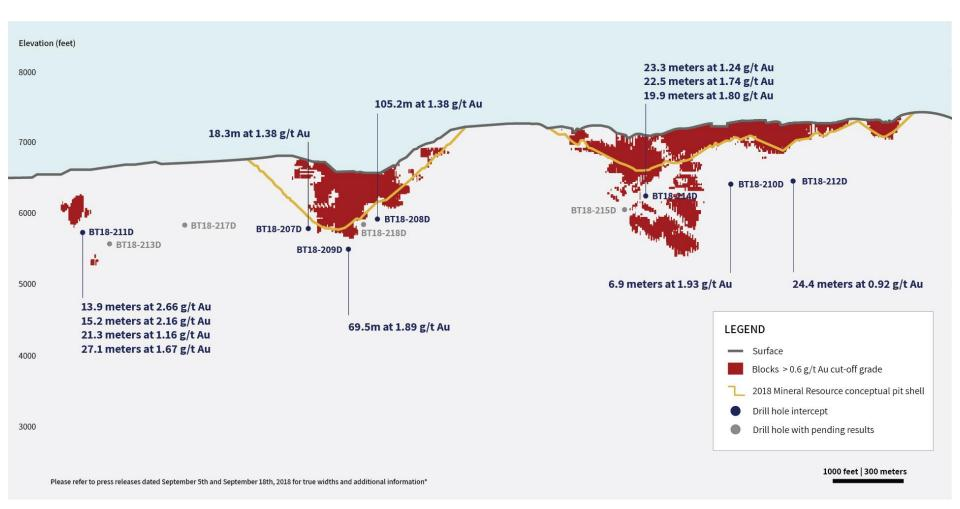


Source: Revival Gold; See September 5th, 2018 Revival Gold press release for further details.

2018 DRILL PROGRAM – RESULTS TO-DATE




Beartrack Block Model Long Section, North-West View



Source: Revival Gold; See September 19, 2018 Revival Gold press release for further details.

BEARTRACK SITE STATUS

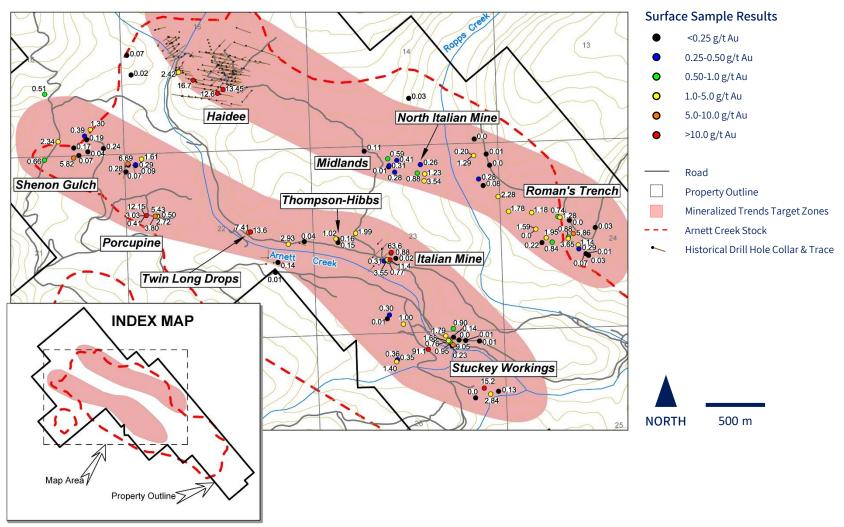
- 17 kms from Salmon, Idaho (population 3,100)
- **Power**, water, roads
- Leach ponds, ADR plant structure, cyanidation permit
- **11,000 sq. ft** core facility



ARNETT 2017 ROCK SAMPLES



107 rock samples, 37 samples > 1 g/t Au



Source: Revival Gold; See Revival Gold November 13th, 2017 press release for further details.

CAPITAL STRUCTURE



Tight structure, strategic funding relationship with Orion

41.9M

Basic Shares

13.5M

Options & Warrants
(avg. exercise px \$0.72 each)

55.4M

Fully Diluted Shares

C\$4.7M

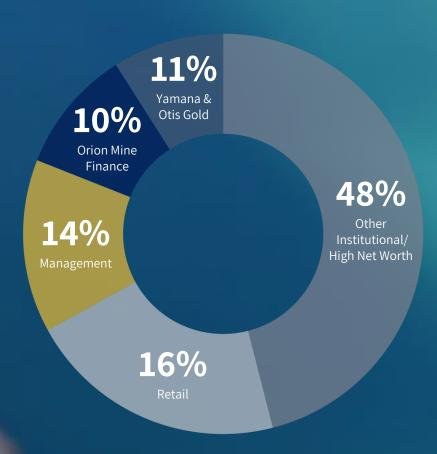
Est. Working Capital
(30 June '18)

C\$0.77

Share Price (5 Sept '18)

C\$32M

Basic Market Cap



WHAT IS NEXT?



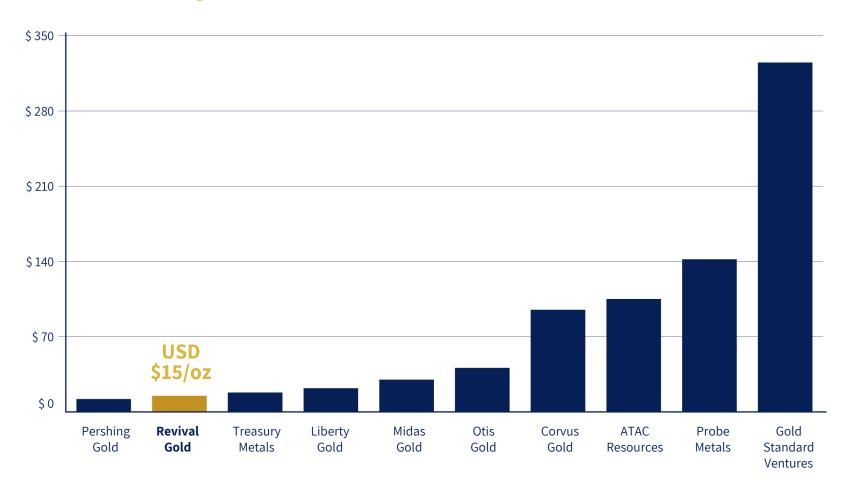
Building the next great growth company in gold

| BEARTRACK ARNETT | Maiden 43-101 Resource | 8,000 m Drilling Targeting 2,000 m D (subject to pe | rilling | Combined Updated Resource | PEA? |
|---------------------|--|--|-------------------------------|---------------------------------|------|
| | | 2018 | | 2019-2020 | |
| BUILD AWARENESS | Growing <i>Echelon (\$1.90 Paradigm</i> | | | | |
| PURSUE GROWTH | | Completed Tuck-ins | Assessing New Acquisitions | | |

RELATIVE VALUE



\$US/ounce M&I gold resources



Source: PI Financial with data from Thomson Eikon, company documents, NI-43-101 Reports, prices as of August 7, 2018 close.

INVESTMENT RATIONALE



FAST TRACKING

- Veteran gold team
- Strategic relationship with Orion
- Funded

FUNDING*

4.7

CAD\$ MM cash

PROVEN PROPERTY

- Brownfield site
- Past producer at much lower gold prices
- >60% of resources in indicated category

TARGETING

>3

MM oz Au

STRONG UPSIDE

- Growing interest in North American gold assets
- Attractive valuation relative to peers

VALUATION*

15

\$US/oz M&I Au

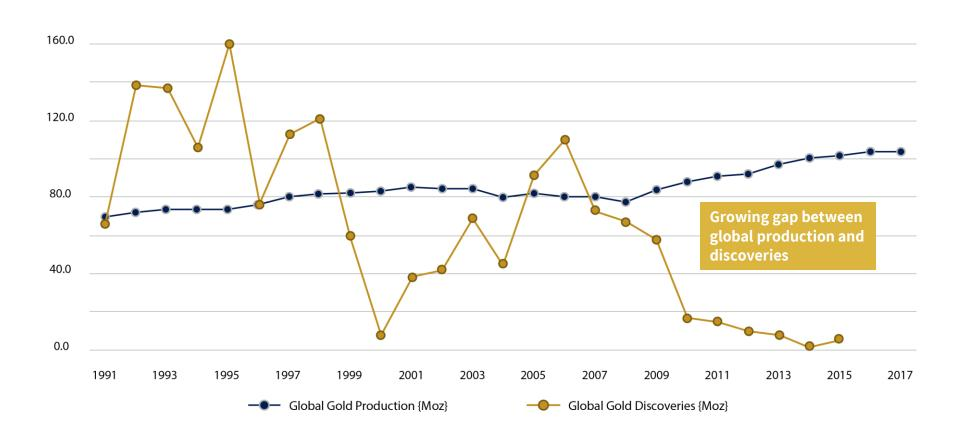
^{*}Funding as at June 30, 2018; Valuation per page 19.



THE GROWING GAP



Global production vs. discoveries



Source: SNL, GFMS, Paradigm Capital Inc.

PROPERTY AGREEMENTS



Beartrack: Key terms with subsidiary of Yamana Gold announced September 7th, 2017

- 1 MM shares and US\$250,000 paid;
 further 3mm shares due over four years
- US\$10 MM in exploration over four years;
 including US\$4 MM by September 29, 2019
- Funding remediation costs in years three and four of the Agreement (approximately US\$850,00 each year)
- Payment of the greater of US\$6/oz of resource or US\$15/oz in reserve in year seven plus 1% NSR
- Obligation to assume remaining site remediation obligation on close of acquisition

Arnett: Terms announced June 30, 2017. Additional properties acquired and announced on July 24, 2018

- As at September 2018, remaining property acquisition payment costs total US\$1.15MM over the next four years
- Various NSRs apply ranging from 1% to 2% with buy-back rights totalling US\$4MM

BEARTRACK 2018 RESOURCE



| Resource Category ¹⁻⁴ | Tonnes ('000) | Gold Grade (g/t Au) | Contained Gold Ounces ('000) |
|-----------------------------------|-------------------------|-------------------------------|--|
| Indicated Heap Leach ⁵ | 12,060 | 0.71 | 276 |
| Indicated Mill | 21,305 | 1.37 | 938 |
| Total Indicated | 33,365 | 1.13 | 1,214 |
| Inferred Heap Leach ⁵ | 2,091 | 0.81 | 54 |
| Inferred Mill | 14,812 | 1.49 | 710 |
| Total Inferred | 16,903 | 1.41 | 765 |

- 1. Mineral Resources that are not Mineral Reserves do not have demonstrated economic viability. It is reasonably expected that most of Inferred Mineral Resources could be upgraded to Indicated Mineral Resources with continued exploration.
- 2. Mineral Resources were tabulated for model blocks with positive net value that lie within an optimized conceptual pit. Economic parameters US\$1,300 Au, Heap Leach Recovery: 85% of cyanide soluble gold, Mill Recovery: 84% of contained gold by fire assay, Mining Cost: US\$2.66/tonne, Heap Leach Processing Cost: U\$5.00/tonne, Mill Processing Cost US\$17.00/tonne, G&A Cost: US\$1.75/tonne, Pit Slope Angle: 45 degrees. The price, recovery and cost data translate to a breakeven gold cut-off grade of approximately 0.61 g/t gold and 0.26 g/t cyanide soluble gold for mill and heap leach respectively.
- 3. Rounding may result in apparent discrepancies between tonnes, grade, and contained metal content.

 The estimate of mineral resources may be materially affected by geology, environment, permitting, legal, title, taxation, socio-political, marketing other relevant issues.
- 4. The effective date of the mineral resource estimate is April 18, 2018.
- 5. Heap Leach material defined by cyanide soluble grade leach characteristics.

See Revival Gold Beartrack 43-101 Technical Report dated July 12, 2018 for further details.

BEARTRACK 2018 RESOURCE (cont'd)

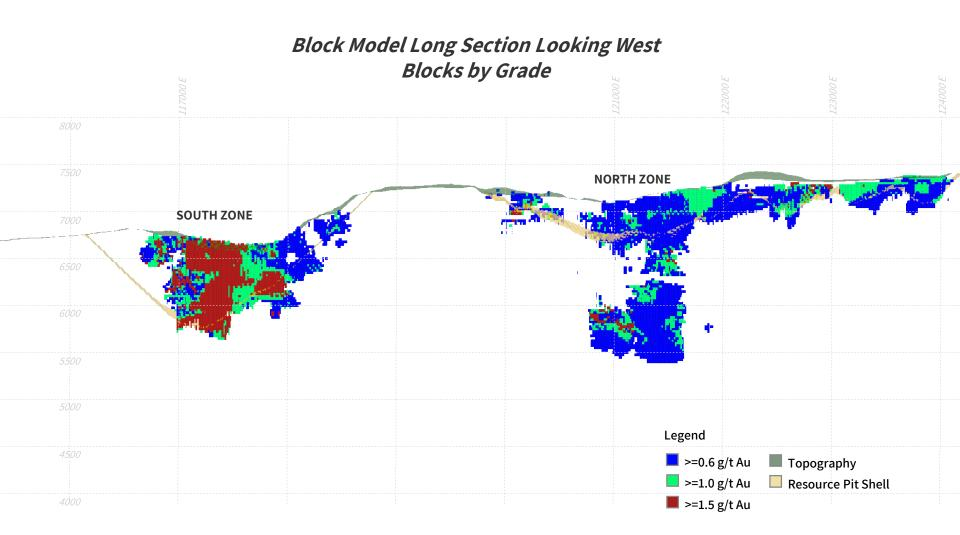


- Mineral Resource estimated from 458 drill holes totalling approximately 71,000 meters of core and RC holds
 - 1990-97: 424 core and RC holes totaling approximately 57,450 meters
 - 2012-17: 34 core holes totalling approximately 13,740 meters
- US\$1,300/ounce gold price resulted in a 0.61 g/t gold mill cut-off and a 0.26 g/t cyanide soluble gold heap leach cut-off
- Recovery:
 - Heap Leach: 85% of cyanide soluble gold (or 68% of contained gold)
 - Mill: 84% of contained gold
- Mineral Resources estimated using inverse distance cubed (ID³) grade model; compares favorably with ordinary kriging
- Blocks measure 7.62 meters (25 feet) in each direction
- Drill hole spacing:
 - Indicated Resource: approximately 30 meters (100 feet)
 - Inferred Resource: approximately 60 meters (200 feet)

See Revival Gold Beartrack 43-101 Technical Report dated July 12, 2018 for further details.

BEARTRACK 2018 RESOURCE BLOCK MODEL



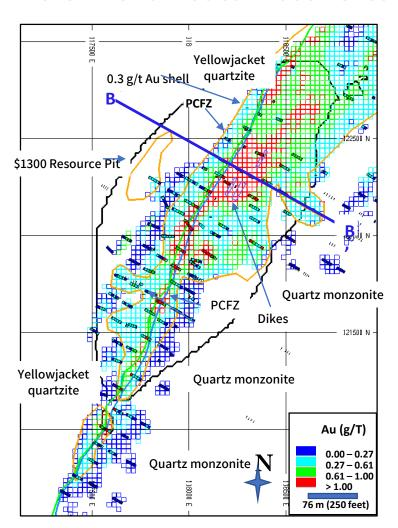


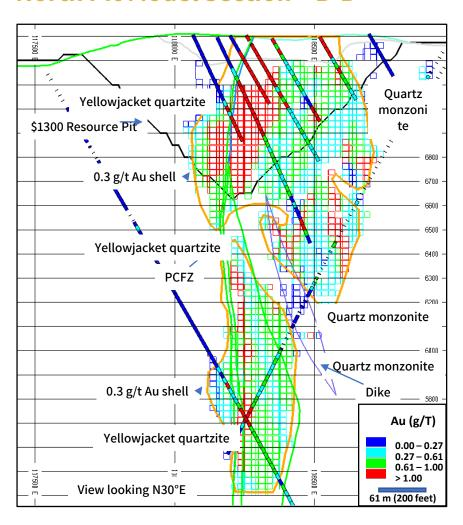
Source: Revival Gold

BEARTRACK CROSS SECTION - NORTH PIT AU MODEL REVIVAL DID.



North Pit Au Model – 7000 Level North Pit Model Section – B-B'

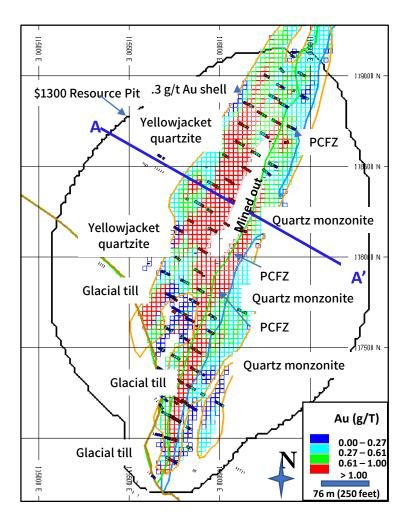




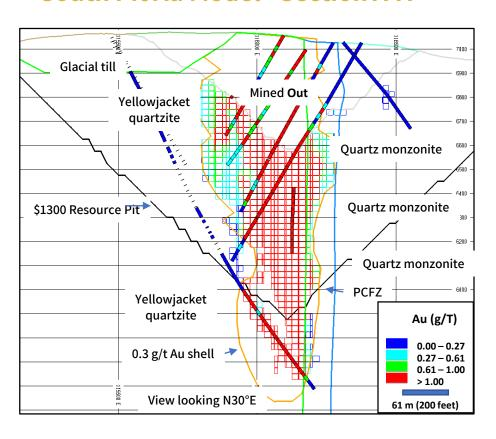
Source: Revival Gold; See Beartrack 43-101 Technical Report dated July 12, 2018 for further details.

BEARTRACK CROSS SECTION – SOUTH PIT AU MODEL REVIVAL DE LA CONTROLL REVIVAL DE LA CONTROLL





South Pit Au Model – 6600 Level South Pit Au Model - Section A-A'

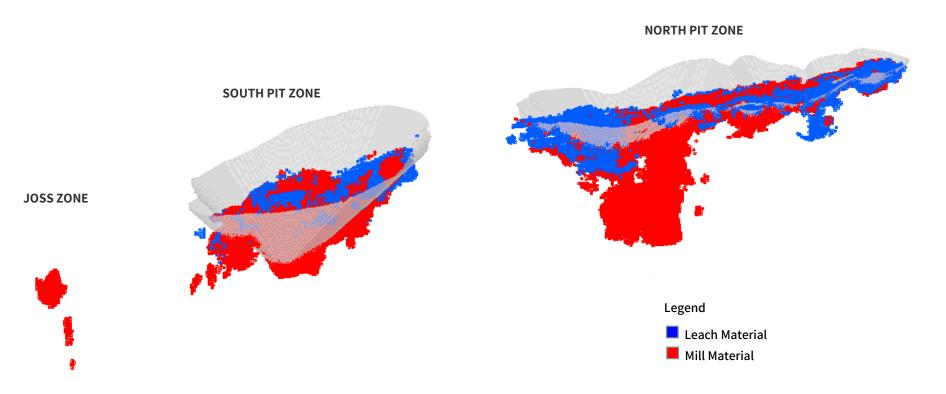


Source: Revival Gold; See Beartrack 43-101 Technical Report dated July 12, 2018 for further details.

BEARTRACK 2018 RESOURCE BLOCK MODEL



3D Block Model Long Section Looking North West Blocks by Destination (all blocks > 0.61 g/t cut-off grade)



Source: Revival Gold

SOUTH PIT ZONE CORE

BT17-204D

78.3 m to 81.1 m 4.07 g/t Au Yellowjacket Formation, oxide mineralization

BT17-203D

101.6 m to 103.4 m 3.97 g/t Au Mylonitized Quartz, Monzonite, sulfide zone



END NOTES



1. Beartrack Resource (page 3, 6)

33.3 million tonnes at 1.13 g/t Au for 1,214,000 ounces Au in indicated resource and 16.9 million tonnes for 1.41 g/t Au for 765,000 ounces Au. See Revival Gold Beartrack 43-101 Technical Report dated July 12, 2018 for further details.

2. Arnett Historic Resource (page 3, 7)

The historical resource at Arnett was reported by Pincock, Allan & Holt in an updated conceptual study issued in 1994 (the "PAH 1994 Update"). Historical indicated geologic resources in the PAH 1994 Update were reported as 10.9 million tonnes at 0.93 grams of gold per tonne (12 million tons at 0.027 ounces of gold per ton) containing approximately 327,000 ounces of gold. Historical inferred geologic resources in the PAH 1994 Update were reported as 2.6 million tonnes at 0.62 grams of gold per tonne (2.9 million tons at 0.018 ounces of gold per ton) containing approximately 53,000 ounces of gold. The PAH 1994 Update was prepared prior to the implementation of NI 43-101 and does not conform to this standard. A qualified person has not done sufficient work to classify the historical estimate as current mineral resources or mineral reserves and Revival Gold is not treating the historical estimate as current mineral resource or mineral reserve. The Project will require considerable further evaluation in order to verify the PAH 1994 Update. See Revival Gold press release dated July 24, 2018 for further details.

3. Combined Production, Resource & Historic Resource from Area (page 9)

Documented production and historic resources of gold totals: 475,000 - 600,000 oz of placer gold production (Johnson et al, 1998), 600,000 oz of hard rock gold production at Beartrack (Meridian Gold), 327,000 oz of gold in historic indicated resources and 53,000 oz of gold in historic inferred resources at Arnett (see Endnote 2) and 1,214,000 oz gold in indicated resource and 765,000 oz gold in inferred resources at Beartrack (see Endnote 1).

